

TOMMIE SEITZ
INTERIM DIRECTOR, OIL AND GAS DIVISION
WILLIAM B. MIERTSCHIN
ASSISTANT DIRECTOR, SITE REMEDIATION

### RAILROAD COMMISSION OF TEXAS

### OIL AND GAS DIVISION

### VOLUNTARY CLEANUP PROGRAM FINAL CERTIFICATE OF COMPLETION NOT RELYING ON CONTROLS

As provided for Chapter 91, Subchapter 0, Texas Natural Resource Code.

I, WILLIAM B. MIERTSCHIN, ASSISTANT DIRECTOR OF THE SITE REMEDIATION SECTION, OIL AND GAS DIVISION, RAILROAD COMMISSION OF TEXAS, CERTIFY UNDER CHAPTER 91, SUBCHAPTER 0, TEXAS NATURAL RESOURCE CODE, THAT NECESSARY RESPONSE ACTIONS HAVE BEEN COMPLETED FOR VOLUNTARY CLEANUP PROGRAM SITE VCP NO.10-30012 AS OF 14 DECEMBER 2006 FOR THE TRACT OF LAND DESCRIBED IN EXHIBIT "A': BASED ON THE AFFIDAVIT OF COMPLETION OF RESPONSE ACTION, EXHIBIT "B" AND WHICH ARE FURTHER DESCRIBED IN THE APPROVED FINAL REPORT FOR THE SITE. THE APPLICANT WAS NOT A RESPONSIBLE PARTY UNDER SECTION 91.113. ON THE DATE OF ISSUANCE OF THIS CERTIFICATE THE APPLICANT IS QUALIFIED TO OBTAIN THE PROTECTION FROM LIABILITY PROVIDED BY CHAPTER 91, SUBCHAPTER 0, TEXAS NATURAL RESOURCE CODE.

EXECUTED this 14th Day of December 2006.

William B. Miertschin, Assistant Director
Site Remediation Section

STATE OF

Texas

COUNTY OF Travis

BEFORE ME, personally appeared William B. Miertschin, Assistant Director, Site Remediation Section, of the Railroad Commission of Texas, known to me to be the person and agent of said commission whose name is subscribed to the foregoing instrument, and he acknowledged to me that he executed the same for the purposes and in the capacity therein expressed.

GIVEN UNDER MY HAND AND SEAL OF OFFICE, this the 14th Day of December 2006.

DAVID A. CORNETT Notary Public, State of Texas My Commission Expires

JUNE 17,2009

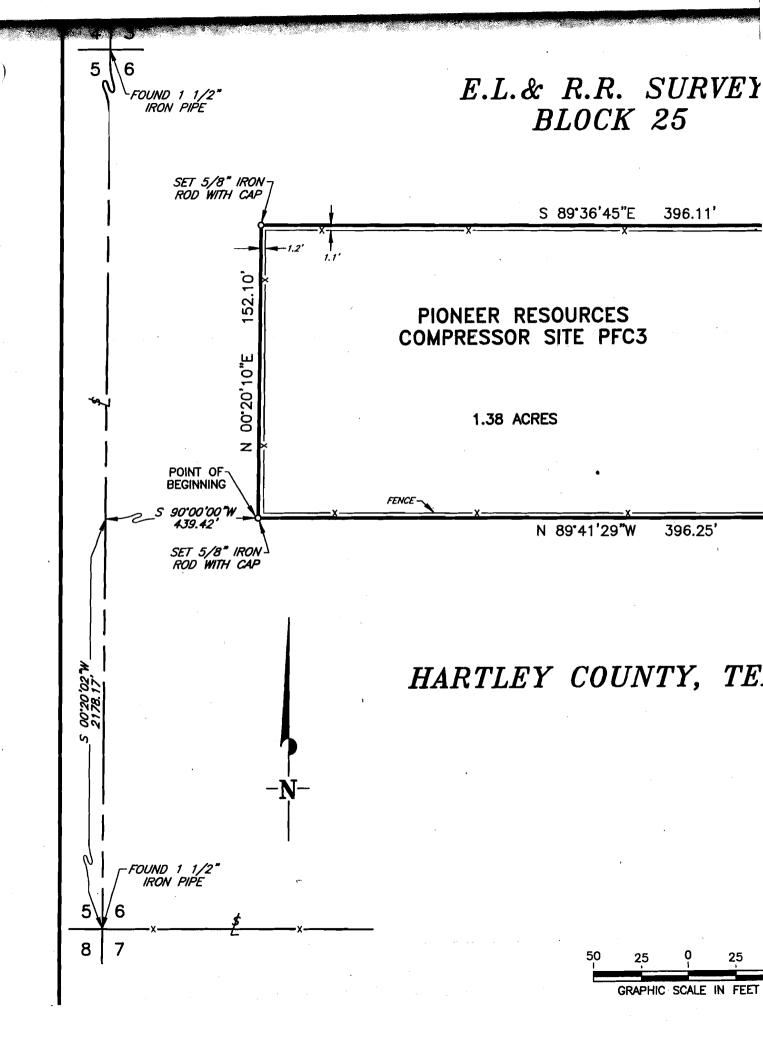
Notary without Bond

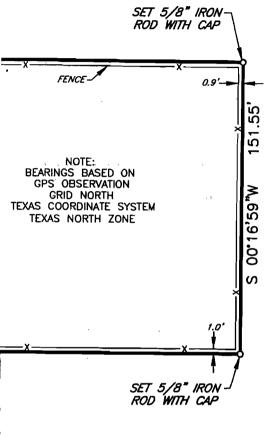
Notary Public in and for the State of Texas

## EXHIBIT "A" RAILROAD COMMISSION OF TEXAS VOLUNTARY CLEANUP PROGRAM

LEGAL DESCRIPTION OF THE Pioneer Compressor Station #3

1.38 Acres Hartley County, Texas VCP No. 10-30012





#### DESCRIPTION

All that certain tract or parcel of land in Section 6, Block 25, E.L.& R.R. Survey, Hartley County, Texas, being more particularly described as follows:


BEGINNING at a 5/8" Iron Rod with cap set for the Southwest corner of this tract or parcel, from whence a 1 1/2" Iron Pipe found for the Southwest corner of said Section 6 bears S 90°00'00"W a distance of 439.42 feet and S 00°20'02"W a distance of 2178.17 feet;

THENCE N 00°20'10"E a distance of 152.10 feet to a 5/8" Iron Rod with cap set for the Northwest corner of this tract or parcel; THENCE S 89"36'45"E a distance of 396.11 feet to a 5/8" Iron Rod with cap set for the Northeast corner of this tract or parcel; THENCE S 00°16'59"W a distance of 151.55 feet to a 5/8" Iron Rod with cap set for the Southeast corner of this tract or parcel; THENCE N 89°41'29"W a distance of 396.25 feet to the POINT OF BEGINNING, and containing 1.38 Acres, more or less.

### CERTIFICATE

I, V. Lynn Bezner, do hereby certify that the above plat and description are true and correct as determined by a survey made on the ground under my supervision.

V. Lynn Bedner Registered Professional Land Surveyor No.2057



-			
NO.	REVISION	DATE	BY
SURVEYED BY: B.ALLEN			
DRAWN BY: D.W.GEE			

Eco-Logical Environmental Serv., Inc.

SURVEYING AND MAPPING BY TOPOGRAPHIC LAND SURVEYORS SCALE: 1" = 50' DATE: 7-15-03 JOB NO .: 88830 DRAWING NUMBER: (MISCSURV)88830

# EXHIBIT "B" RAILROAD COMMISSION OF TEXAS VOLUNTARY CLEANUP PROGRAM AFFIDAVIT OF COMPLETION OF RESPONSE ACTION

I, Mr. Michael Jacobs, representing Pioneer Natural Resources U.S.A, Inc. have completed response actions pursuant to Chapter 91, Subchapter O, Texas Natural Resource Code, at the tract of land described in Exhibit " A to this certificate that pertains to the Pioneer Compressor Station #3, VCP No. 10-30012 located in Hartley County, Texas. The Site was owned by the Excell Cattle Company at the time the application to participate in the Voluntary Cleanup Program was filed. The Applicant has submitted and received approval from the Railroad Commission of Texas Voluntary Cleanup Program on all plans and reports required by the Voluntary Cleanup Agreement. The plans and reports were prepared using a prudent degree of inquiry of the Site consistent with accepted industry standards to identify all contaminants, waste and contaminated media of regulatory concern. The response actions for the site have achieved response action levels acceptable for unrestricted residential use with no reliance on institutional or physical controls as determined by the standards of the RRC. The response actions eliminate substantial present or future risk to **public** health and safety and to the environment from releases and threatened releases of contaminants at or from the Site. The Applicant has not acquired this certificate of completion by fraud, misrepresentation, or knowing failure to disclose material information. Further information concerning the **response** actions at this Site may be found in the final report at the central office of the RRC under VCP No. 10-30012.

The preceding is true and correct to the best of my knowledge and belief

**Applicant** 

3v. M. - 0 - 4 \

Print Name: MICHATEL JACOBS

STATE OF TEXAS COUNTY OF MIDLAND

BEFORE ME, personally appeared

michael Jacobs , knowh to me to be the person and agent of said commission whose name is subscribed to the foregoing instrument, and he acknowledged to me that he executed the same for the purposes and in the capacity therein expressed.

GIVEN UNDER MY HAND AND SEAL OF OFFICE, DEC. 7,2006

JUDY WALTERS
Notary Public, State of Texas
My Commission Expires
August 03, 2008

Notary Public in and for the State of Texas